

India Meteorological Department (Ministry of Earth Sciences)

BULLETIN NO. 06 (BOB/09/2022)

TIME OF ISSUE: 2030 HOURS IST DATED: 07.12.2022

FROM: INDIA METEOROLOGICAL DEPARTMENT (FAX NO. 24643965/24699216/24623220)

TO: CONTROL ROOM, NDM, MINISTRY OF HOME AFFAIRS (FAX.NO. 23093750)

CONTROL ROOM NDMA (FAX.NO. 26701729)

CABINET SECRETARIAT (FAX.NO.23012284, 23018638)

PS TO HON'BLE MINISTER FOR S & T AND EARTH SCIENCES (FAX NO.23316745)

SECRETARY, MOES (FAX NO. 24629777)

H.Q. (INTEGRATED DEFENCE STAFF AND CDS) (FAX NO. 23005137/23005147)

DIRECTOR GENERAL, DOORDARSHAN (23385843)

DIRECTOR GENERAL, AIR (23421105, 23421219)

PIB MOES (FAX NO. 23389042)

UNI (FAX NO. 23355841)

D.G. NATIONAL DISASTER RESPONSE FORCE (NDRF) (FAX NO. 26105912, 2436 3260)

DIRECTOR, PUNCTUALITY, INDIAN RAILWAYS (FAX NO. 23388503)

CHIEF SECRETARY, ANDAMAN & NICOBAR ISLANDS (FAX NO. 03192-232656)

CHIEF SECRETARY, GOVT. WEST BENGAL (FAX NO. 033-22144328)

CHIEF SECRETARY, GOVT. OF ODISHA (FAX NO. 0674 -2536660)

CHIEF SECRETARY, GOVT. OF ANDHRA PRADESH (FAX NO. 0863-2441029, 08645-246600)

CHIEF SECRETARY, GOVT. OF TAMIL NADU (FAX NO. 044-25672304)

CHIEF SECRETARY, GOVT. OF PUDUCHERRY (FAX NO. 0413-2337575, 2334145)

Sub: Deep Depression over Southwest and adjoining Southeast Bay of Bengal (Precyclone watch for north Tamilnadu, Puducherry and south Andhra Pradesh coasts)

The Deep Depression over Southwest & adjoining Southeast Bay of Bengal moved west-northwestwards with a speed of 10 kmph during past 06 hours and lay centred at 1730 hours IST of today, the 07th December, 2022 over Southwest and adjoining Southeast Bay of Bengal, near latitude 8.9°N and longitude 85.0°E, about 410 km east-northeast of Trincomalee (Sri Lanka), about 550 km east of Jaffna (Sri Lanka), about 610 km east-southeast of Karaikal and about 700 km southeast of Chennai.

It is very likely to move west-northwestwards and intensify further gradually into a Cyclonic Storm and reach Southwest Bay of Bengal off north Tamil Nadu-Puducherry & adjoining south Andhra Pradesh coasts by 08th December morning. It will continue to move west-northwestwards and cross north Tamilnadu, Puducherry and adjoining south Andhra Pradesh coast between Puducherry and Sriharikota with a maximum sustained wind speed of 65-75 kmph gusting to 85 kmph around early hours of 10th December.

Forecast track and intensity are given below:

Date/Time(IST)	Position (Lat. ⁰ N/ long. ⁰ E)	Maximum sustained surface wind speed (Kmph)	Category of cyclonic disturbance
07.12.22/1730	8.9/85.0	55-65 gusting to 75	Deep Depression
07.12.22/2330	9.3/84.4	60-70 gusting to 80	Cyclonic Storm
08.12.22/0530	9.8/83.8	70-80 gusting to 90	Cyclonic Storm
08.12.22/1130	10.2/83.4	80-90 gusting to 100	Cyclonic Storm
08.12.22/1730	10.6/82.9	80-90 gusting to 100	Cyclonic Storm
09.12.22/0530	11.2/82.1	75-85 gusting to 95	Cyclonic Storm
09.12.22/1730	11.9/80.9	70-80 gusting to 90	Cyclonic Storm
10.12.22/0530	12.6/80.0	55-65 gusting to 75	Deep Depression

10.12.22/1730 12.8/79.3	30-40 gusting to 50	Depression
-------------------------	---------------------	------------

Warnings:

(i) Rainfall (warning graphics enclosed)

- ❖ Light to moderate rainfall at most places with heavy to very heavy falls at isolated places very likely over coastal Tamilnadu, Puducherry & Karaikal and isolated heavy rainfall over adjoining areas of south coastal Andhra Pradesh and Rayalaseema on 08th December.
- Light to moderate rainfall at most places with heavy to very heavy rainfall at a few places and extremely heavy rainfall at isolated places very likely over north coastal Tamilnadu, Puducherry and adjoining south Coastal Andhra Pradesh and isolated heavy to very heavy rainfall likely over north interior Tamilnadu and adjoining Rayalaseema on 09th December.
- ❖ It is likely to reduce to Light to moderate rainfall at most places with heavy to very heavy rainfall at isolated places likely over north Tamilnadu and Rayalaseema and south Andhra Pradesh on 10th December.

(ii) Wind warning:

- Squally wind, speed reaching 50-60 kmph gusting to 70 kmph, is likely to prevail over Southeast Bay of Bengal during next 12 hours and then reduce to 40-45 kmph gusting to 55 kmph on 8th Dec.
- ❖ Squally wind, speed reaching 55-65 kmph gusting to 75 kmph prevailing over Southwest Bay of Bengal, would increase gradually becoming 60-70 kmph gusting to 80 kmph from 7th night. It would further increase becoming Gale wind, speed reaching 70-80 kmph gusting to 90 kmph, over the region from 8th morning and 80-90 kmph gusting to 100 kmph during 08th evening to 09th morning. It would decrease thereafter gradually.
- Squally wind, speed reaching 40-50 kmph gusting to 60 kmph, likely to commence along & off Tamilnadu, Puducherry, south Andhra Pradesh and north Sri Lanka coasts coast from 08th December morning, becoming 50-60 kmph gusting to 70 kmph from 08th December evening, 70-80 kmph gusting to 90 kmph from 09th December evening to 10th December morning. It is likely to reduce gradually to 50-60 kmph gusting to 70 kmph by afternoon of 10th December and then to 40-50 kmph gusting to 60 kmph by 10th December night.
- Squally wind, speed reaching 40-50 kmph gusting to 60 kmph, likely over Gulf of Mannar from 08th December evening becoming 50-60 kmph gusting to 70 kmph from 09th December evening to 10th December morning. It is likely to reduce gradually thereafter.

(iii) Sea condition

- ❖ Sea condition likely to be rough to very rough over Southeast Bay of Bengal on 07th.
- ❖ Sea condition likely to be rough to very rough over Southwest and adjoining areas of Westcentral Bay of Bengal till 7th night and very rough to high thereafter till 10th morning and improve gradually thereafter.
- Sea condition likely to be rough to very rough along & off South Andhra Pradesh, Tamil Nadu, Puducherry and Sri Lanka coasts on 07th, 08th and 10th and high on 9th December.

(iv) Fishermen Warning (warning graphics enclosed)

Fishermen are advised not to venture into:

- Southeast Bay of Bengal on 07th December.
- Southwest Bay of Bengal during 07th-10th December
- ❖ Along & off Sri Lanka coast during 07th-09th December.
- ❖ Along & off Tamilnadu, Puducherry and South Andhra Pradesh coasts and Gulf of Mannar during 07th-10th December.
- Fishermen out at sea should return to the coast or move to the safe area.

(v) Adverse Weather Warning for onshore and off-shore operations

❖ Regulate on-shore and off-shore operations over Southeast Bay of Bengal on 07th and over Southwest Bay of Bengal during 07th-10th; along & off Tamilnadu-Puducherry-South Andhra Pradesh coasts and Gulf of Mannar during 08th-10th December.

(vi) Damage expected over Coastal Tamilnadu, Puducherry and adjoining south coastal Andhra Pradesh

- ❖ Damage to thatched houses/ huts. Unattached metal sheets may fly.
- Minor damage to power and communication lines.
- ❖ Major damage to Kutcha and some damage to Pucca roads. Flooding of escape routes.
- Breaking of tree branches, uprooting of small trees. Dead limbs blown from trees.
- ❖ Damage to banana and papaya trees and near coastal agriculture due to salt spray. Damage to paddy and other standing crops.
- Inundation/localized flooding in low lying areas due to heavy rains
- ❖ Traffic may be disrupted due to poor visibility in association with heavy rain

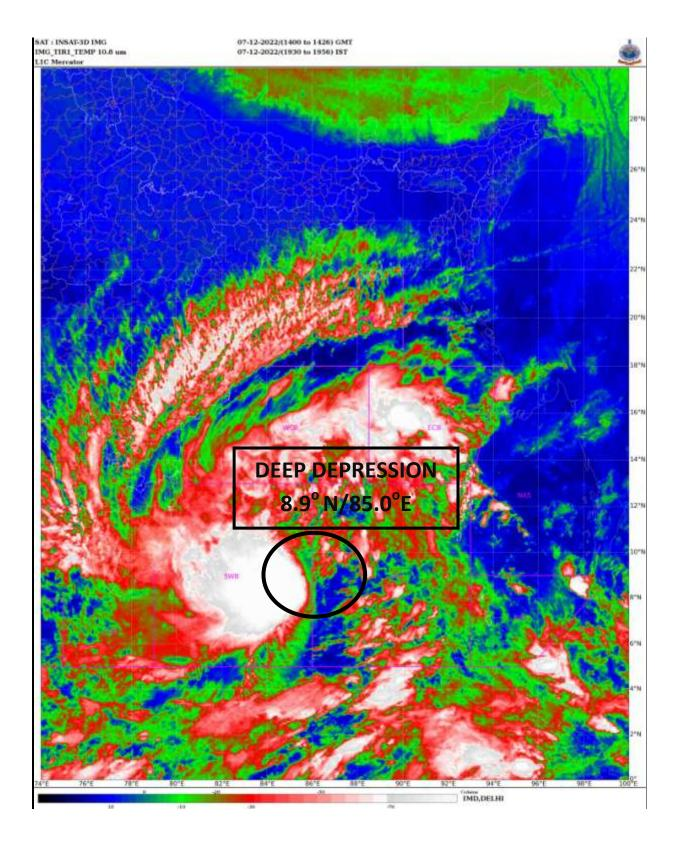
(vil) Action suggested over Coastal Tamilnadu, Puducherry and adjoining south coastal Andhra Pradesh

- ❖ Total suspension of fishing operations during 07th-10th December.
- Regulate onshore and off-shore operations during 7-10 Dec.
- People are advised to be cautious while going outside.
- Regulate traffic.
- People should not move nearby to vulnerable structures.

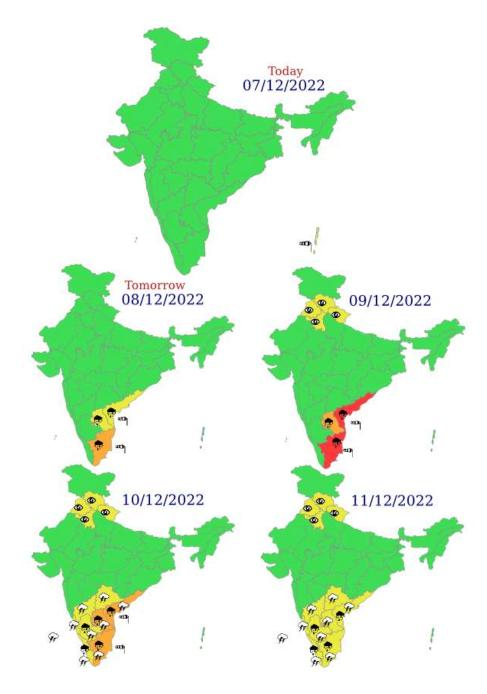
System is under continuous surveillance and the next bulletin will be issued at 0230 hours IST of 08th Dec, 2022.

(RK JENAMANI) Scientist F, Cyclone Warning Division, New Delhi

Copy to: ACWC Kolkata/ ACWC Chennai/ CWC Bhubaneswar/CWCVisakhapatnam/MO Port Blair



Multi hazard Warning Graphics



LEGEND: Spatial rainfall distribution: Isolated: <25%, A few: 26-50%, Many: 51-75%, Most: 76-100% Rainfall amount (mm): Heavy rain: 64.5 – 115.5, Very heavy rain: 115.6 – 204.4, Extremely heavy rain: 204.5 or more.





OBSERVED AND FORECAST TRACK OF DEEP DEPRESSION OVER SOUTHWEST AND ADJOINING SOUTHEAST BAY OF BENGAL BASED ON 1200 UTC OF 07th DECEMBER, 2022.



DATE/TIME IN UTC IST=UTC + 0530

L: LOW PRESSURE AREA

WML: WELL MARKED LOW PRESSURE AREA

D: DEPRESSION (17-27 KT)

DD: DEEP DEPRESSION (28-33 KT) CS: CYCLONIC STORM (34-47 KT)

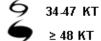
SCS: SEVERE CYCLONIC STORM (48.63KT)

VSCS: VERY SEVERE CYCLONIC STORM (64-89 KT)

ESCS: EXTREMELY SEVERE CYCLONIC STORM (90-119 KT)

Sucs: Super cyclonic Storm 2 120 KT)











OBSERVED AND FORECAST TRACK ALONGWITH QUADRANT WIND DISTRIBUTION OF DEEP DEPRESSION OVER SOUTHWEST AND ADJOINING SOUTHEAST BAY OF BENGAL BASED ON 1200 UTC OF 07th DECEMBER, 2022.



DATE/TIME IN UTC IST=UTC + 0530

L: LOW PRESSURE AREA

WML: WELL MARKED LOW PRESSURE AREA

D: DEPRESSION (17-27 KT) DD: DEEP DEPRESSION (28-33 KT)

CS: CYCLONIC STORM (34.47 KT)
SCS: SEVERE CYCLONIC STORM (48.63KT)

VSCS: VERY SEVERE CYCLONIC STORM (64-89 KT)

ESCS: EXTREMELY SEVERE CYCLONIC STORM (90-119 KT) SuCS: SUPER CYCLONIC STORM № 120 KT)

LESS THAN 34 KT

34-47 KT ≥ 48 KT

OBSERVED TRACK FORECAST TRACK

CONE OF UNCERTAINTY AREA OF MAXIMUM SUSTAINED WIND SPEED:

28-33 KT (52-61 KMPH)

34-49 KT (62-91 KMPH) 50-63 KT (92-117 KMPH)

≥ 64 KT (≥118 KMPH)

IMPACT OVER THE SEA

MSW (knot/kmph)	Impact	Action
28-33 (52-61)	Very rough seas	Total suspension of fishing operations
34-49 (62-91)	High to very high seas	Total suspension of fishing operations
50-63 (92-117)	Very high seas	Total suspension of fishing operations
≥ 64 (≥118)	Phenomenal	Total suspension of fishing operations

Fishermen warning graphics Day 1: 07.12.2022/11:30AM to 08.12/2022/05:30AM Day 2: 08.12.2022/05:30AM to 09;12.2022/05:30AM NWA NWA NEA * WCA WCA SEA SEA SWA SWA SAS Day 4: 10.12.2022/05:30AM to 11.12.2022/05:30AM 0.10.12.2022/05:30AM Day 3: 09.12.2022/05:30AM NWA WCA ECB NAS SEA SEA SWA SAS SAS Squally WX with wind speed 40-45 kmph gusting to 55 kmph Day 5: 11.12.2022/05:30AM to 12:12.2022/05:30AM Squally WX with wind speed 45-55 kmph gusting to 65 kmph Squally wind speed 45-55 kmph gusting to 65 kmph Squally wind with wind speed 55-65 kmph gusting to 75 kmph Gale wind with wind speed 70-80 kmph gusting to 90 kmph NO WARNING Gale wind with wind speed 89-90 kmph gusting to 100 kmph

NAS P

Fishermen are advised not to

venture into the marked areas.